Coquitlam

City of Coquitlam MINUTES – PUBLIC HEARING

PUBLIC HEARING Monday, July 27, 2020

A Public Hearing convened on Monday, July 27, 2020 at 7:06 p.m. in the Council Chambers, City Hall, 3000 Guildford Way, Coquitlam, B.C. with the following persons present:

Council Members Present:

Mayor Richard Stewart

Councillor Brent Asmundson

Councillor Craig Hodge Councillor Steve Kim

Councillor Trish Mandewo
Councillor Dennis Marsden

Councillor Teri Towner
Councillor Chris Wilson

Councillor Bonita Zarrillo

Staff Present:

Peter Steblin, City Manager

Raul Allueva, Deputy City Manager Annette Fellner, Superintendent RCMP

Jim Ogloff, Fire Chief

Rod Gill, Deputy Fire Chief

Jaime Boan, General Manager Engineering and Public Works
Michelle Hunt, General Manager Finance, Technology and Police

Services

Don Luymes, General Manager Civic Lands and Facilities Jim McIntyre, General Manager Planning and Development Donnie Rosa, General Manager Parks, Recreation and Culture

Services

Andrew Merrill, Director Development Services Curtis Scott, Manager Development – City Land

Chris McBeath, Planner 3 Carman Yeung, Planner 2

Sean O'Melinn, Legislative Services Manager

Kate Nasato, Legislative Services Clerk

REPORT OF DIRECTOR DEVELOPMENT SERVICES

The Director Development Services submitted a written brief to the Public Hearing dated July 21, 2020, a copy of which is attached to and forms a part of these minutes.

ADVERTISING OF PUBLIC HEARING

The Public Hearing was advertised in the Tri-City News on the following dates: Thursday, July 16, 2020 and Thursday, July 23, 2020.

OPENING REMARKS

The Chair provided opening remarks in which he set out the Public Hearing process.

ITEM #1

Reference: PROJ 20-004 Bylaw No. 5058, 2020

Addresses: 3518 Forst Avenue

The intent of **Bylaw No. 5058, 2020** is to amend City of Coquitlam Zoning Bylaw No. 3000, 1996 to rezone the subject property outlined in black on the map marked Schedule 'A' to Bylaw No. 5058, 2020 from RS-8 Large Village Single Family Residential to RS-7 Small Village Single Family Residential.

If approved, the application would facilitate a two lot subdivision of the subject property and the construction of a single-family home, with the potential for a secondary suite, on each of the resulting lots.

The Planner 2 provided an overview of the following:

- Zoning and Land Use Designation
- Proposal
- Recommendation

There were no further representations to this item.

ITEM #2

Reference: PROJ 19-027 Bylaw No. 4978, 2020

Addresses: 611, 613, 615, 619, 623, 625, 629, 631 Cottonwood Avenue, 616, 620, 624, 628, 632, 634, 636, 638, 640, 646 Vanessa Court and a portion of surplus cul-

de-sac on Vanessa Court

The intent of **Bylaw No. 4978, 2020** is to amend City of Coquitlam Zoning Bylaw No. 3000, 1996 to rezone the subject properties outlined in black on the map marked Schedule 'A' to Bylaw No. 4978, 2020 from RS-1 One-Family Residential and RS-3 One-Family Residential to RM-3 Multi-Storey Medium Density Apartment Residential.

If approved, the application would facilitate the development of three six-storey apartment buildings containing a total of 278 market condominium units, including a number of adaptable units. In association with the rezoning application, a road cancellation bylaw is also in process for a portion of surplus cul-de-sac adjacent to 640 and 646 Vanessa Court.

The Director Development Services provided information relating to the phasing of the proposed development and the proposed updates to the road network associated with this application.

The Planner 2 provided an overview of the following:

- Zoning and Land Use Designation
- Proposal
- Recommendation

Brandon Hohenwarter, Development Manager, Polygon Cardinal Homes Ltd., 900 – 1333 West Broadway, Vancouver appeared before Council to provide an overview of the proposed development.

Rhys Leitch, Integra Architecture, 2330 – 200 Granville Street, Vancouver, appeared before Council to provide an onscreen video presentation consisting of a flyover of the proposed development and an onscreen presentation with slides titled as follows:

- Site Context
- Policy Context
- Project Statistics
- Site and Landscape Plan
- Perspective Cottonwood Avenue
- Perspectives Cottonwood Avenue
- Perspective Vanessa Court
- Building Section Through Courtyard

Bruce Hemstock, Landscape Architect, PWL Partnership Landscape Architects, 500 – 1201 West Pender Street, Vancouver, appeared before Council to provide an onscreen presentation with slides titled as follows:

- Cardinal Site Plan
- Residential Courtyard
- Cardinal Street Interface
- Residential Entry
- Neighbourhood Minor node: Cottonwood Avenue and Bresley Street
- Cardinal Site Plan

In response to a question from a member of Council, Rhys Leitch, Integra Architecture, 2330 – 200 Granville Street, Vancouver, appeared again before Council to provide information regarding the orientation of the proposed buildings.

In response to questions from members of Council, the Planner 2 provided information relating to discussions between staff and the applicant regarding the

proposed orientation and design of the building and courtyard, the loading requirements for the proposed development, and the road hierarchy in this area.

The following submissions were received, are attached to, and form a part of these minutes:

- Presentation from Bruce Hemstock, Landscape Architect, PWL Partnership Landscape Architects, 500 – 1201 West Pender Street, Vancouver, received July 24, 2020; and
- 2. Presentation from Rhys Leitch, Integra Architecture, 2330 200 Granville Street, Vancouver, received July 24, 2020.

There were no further representations to this item.

CLOSURE OF PUBLIC HEARING

The Chair declared the Public Hearing closed at 7:47 p.m. on Monday, July 27, 2020.

MINUTES CERTIFI	ED CORRECT
 ·	CHAIR

I hereby certify that I have recorded the Minutes of the Public Hearing held on Monday, July 27, 2020 as instructed, subject to amendment and adoption.

Kate Nasato Legislative Services Clerk

PLANNING AND DEVELOPMENT DEPARTMENT BRIEF TO PUBLIC HEARING, MONDAY JULY 27, 2020

ITEM #1 - PROJ 20-004 - BYLAW NO. 5058, 2020

Application to amend *City of Coquitlam Zoning Bylaw No. 3000, 1996* to rezone the property at 3518 Forst Avenue, from RS-8 Large Village Single Family Residential to RS-7 Small Village Single Family Residential – *Bylaw No. 5058, 2020*.

Recommendation:

That Council give second and third readings to City of Coquitlam Zoning Amendment Bylaw No. 5058, 2020.

First Reading:

On July 13, 2020, Council gave first reading to *Bylaw No. 5058, 2020* and referred the bylaw to Public Hearing.

Additional Information:

At the July 13, 2020 Regular Council meeting, Council did not request any additional information.

m

PLANNING AND DEVELOPMENT DEPARTMENT BRIEF TO PUBLIC HEARING, MONDAY JULY 27, 2020

ITEM #2 - PROJ 19-027 - BYLAW NO. 4978, 2020

Application to amend *City of Coquitlam Zoning Bylaw No. 3000, 1996* to rezone the properties at 611, 613, 615, 619, 623, 625, 629, 631 Cottonwood Avenue, 616, 620, 624, 628, 632, 634, 636, 638, 640, 646 Vanessa Court and a portion of surplus cul-de-sac on Vanessa Court, from RS-1 One-Family Residential and RS-3 One-Family Residential to RM-3 Multi-Storey Medium Density Apartment Residential – *Bylaw No. 4978, 2020*.

Recommendation:

That Council give second and third readings to City of Coquitlam Zoning Amendment Bylaw No. 4978, 2020.

First Reading:

On July 6, 2020, Council gave first reading to *Bylaw No. 4978, 2020* and referred the bylaw to Public Hearing.

Additional Information:

At the July 6, 2020 Regular Council meeting, Council requested the following additional information:

1. Impacts to on-street parking on the abutting streets.

The existing road frontages currently accommodate approximately 23 on-street parking spaces (14 spaces on Cottonwood Avenue and nine spaces on Vanesssa Court). Once the single family driveway letdowns are removed and the new portions of Breslay 5treet and Marshall Street are constructed, there will be approximately 33 on-street parking spaces available along these same road frontages:

- Cottonwood Avenue 15 spaces;
- Marshall Street (east side) 5 spaces;
- Breslay Street (east side) 7 spaces; and
- Breslay Street (west side) 6 spaces.

The Vanessa Court frontage, where all the 'back of house' operations such as loading and garbage pick up will take place, will likely not be able to accommodate any on-street parking. Figures showing the existing and proposed street parking abutting the site are included in Attachment 1.

2. Details on Polygon's proposed marketing strategy and anticipated purchaser demographics. Polygon's has indicated their marketing campaign will concentrate on the local market, with advertising focused primarily on Coquitlam, Burnaby and Vancouver, with no intention to market overseas. It will be a mix of print and digital advertising with possibly radio campaigns and mail drops to targeted areas through Canada Post.

Based on the neighbouring Stanton House located across the street on the west side of Marshall Street, which is also developed by Polygon, the following demographics are anticipated:

- Approximately 50% of purchasers would be first-time home buyers with the other 50% a mix of upsizers, downsizers, and local investors;
- Occupants would be primarily couples or singles; and
- Approximately 20-25% would be households with children.

PLANNING AND DEVELOPMENT DEPARTMENT BRIEF TO PUBLIC HEARING, MONDAY JULY 27, 2020

3. If the applicant were to replace all the small parking spaces with regular spaces in the underground parkade, how many regular spaces would be created?

There are currently 50 small car spaces, representing 24% of the overall parking count (207 total stalls), within the underground parkade. If the applicant were to replace all the small parking spaces with regular spaces, approximately 30 regular spaces will be created with a total loss of 20 spaces (187 total stalls). However, the applicant advises that small spaces are proposed to increase efficiency and to achieve certain aisle width within the underground parkade, and not simply to increase parking count. The small car stalls are located adjacent to service rooms and structural walls where parkade design features necessitate a small space to provide accessibility to the space.


Attachment:

1. Existing On-street Parking and Proposed On-street Parking (Doc# 3782408)

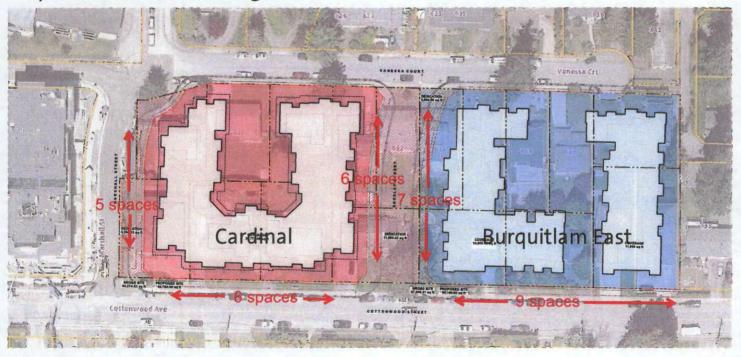
Andrew Merrill, MCIP, RPP

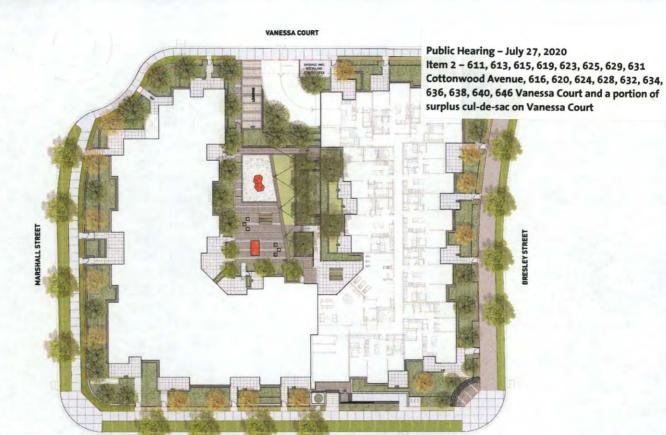
AM/ce

Existing On-street Parking



Proposed On-street Parking





COTTONWOOD AVENUE

CARDINAL I CARDINAL SITE PLAN

Polygon | Coquittam, BC | July 2020 | 1:150







CONCENTS TRANS GRAPA PLANTS
SPICE AND ALLES A RESPONDENCE PLANTS
WITH ALLES
THE MARKET A ANTISS BEYOND WITH BLOWD
THE MARKET A ANTISS BEYOND WITH BLOWD

ELEVATION: PRIVATE STREET FACING ENTRIES







CARDINAL STREET INTERFACE PLAN SCALE 1:200



CARDINAL | CARDINAL STREET INTERFACE

Polygon | Coquitlam, BC | July 2020 | 1:200





ELEVATION: ENTRY MONUMENT SCALE 1:25





CARDINAL RESIDENTIAL ENTRY PLAN SCALE 1:100 0 5 10 m

CARDINAL | RESIDENTIAL ENTRY











ELEVATION: CORNER FEATURE AT MINOR NODE SCALE 1:25

CARDINAL | NEIGHBOURHOOD MINOR NODE: COTTONWOOD AVE AND BRESLEY ST

Polygon | Coquittam, BC | July 2020 | 1:100






CARDINAL | CARDINAL SITE PLAN

SITE CONTEXT

Public Hearing – July 27, 2020 Item 2 – 611, 613, 615, 619, 623, 625, 629, 631 Cottonwood Avenue, 616, 620, 624, 628, 632, 634, 636, 638, 640, 646 Vanessa Court and a portion of surplus cul-de-sac on Vanessa Court



POLYGON

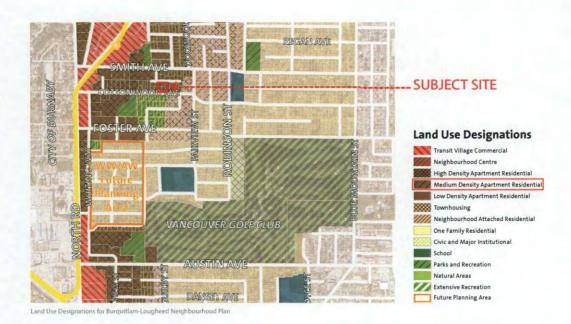


IEW 4 - COTTONWOOD ELEVATION



611-619 Cottonwood Avenue & 616-632 Vanessa Court, Coquitlam BC

POLICY CONTEXT



PROJECT STATISTICS

	PERMITTED /	REQUIRED	PROF	OSED	
ROSS SITE AREA	64,275 s	q.ft.	64,275	sq.ft.	
EDICATIONS			15,489	sq.ft.	
ET SITE AREA			48,786	sq.ft.	
SR (FLOOR AREA RATIO)	2.3 F	AR	2.17	FAR	
TOTAL FLOOR SPACE	147,833 s	q.ft.	139,194	sq.ft.	
LOT COVERAGE (MAX)	45%		51%		
ZONING	RS-1		RM-3		
OUTDOOR AMENITY			6,437.00	sq.ft.	
INDOOR AMENITY		BELL	1,342.00	sq.ft.	
TOTAL AMENITY	7,536 5	q.ft.	7,779	sq.ft.	
UNIT MIX SUMMARY					
	NUMBER	AVERAGE L	INIT SIZE	TOTAL	AREA
1 BED	28	670	sq.ft.	18,768	sq.ft.
2 BED	94	894	sq.ft.	85,815	sq.ft.
2 BED + DEN	6	1,334	sq.ft.	6,802	sq.ft.
3 BED	12	1,335	sq.ft.	11,348	sq.ft.
TOTAL	140	The same		122,733	sq.ft.
PARKING					
	REQU	IRED	102	PROV	IDED
1 BED DWELLING (28)	28 :	spaces		39	spaces
2+ BED DWELLING (104)	140	spaces		140	spaces
VISITORS (140)	28	spaces	100	28	spaces
TOTAL	196 s	paces	-	207	spaces
SECURE BYCICLE PARKING	175 s	paces		179	spaces'
SHORT-TERM BICYCLE PARKING	6 8	paces		6	spaces
ELECTRIC VEHICLE SPACES	140	spaces		140	spaces







611-619 Cottonwood Avenue & 616-632 Vanessa Court, Coquitlam BC

SITE & LANDSCAPE PLAN








PERSPECTIVE - COTTONWOOD AVENUE



View looking at the south-east corner







611-619 Cottonwood Avenue & 616-632 Vanessa Court, Coquitlam BC

PERSPECTIVES - COTTONWOOD AVENUE



View of the front entrance



PERSPECTIVES - VANESSA COURT



View looking at the north-east corner









611-619 Cottonwood Avenue & 616-632 Vanessa Court, Coquitlam BC

BUILDING SECTION THROUGH COURTYARD

