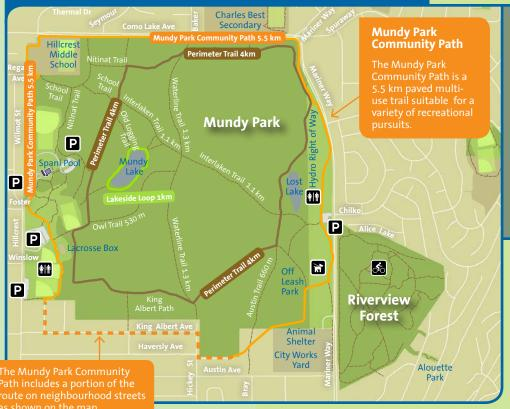


b Mundy Park & Riverview Forest Trails



Mundy Park is among the community' most treasured assets. The 178-hectare park and trail system offers visitors an

community pathway encircles the park and can be completed on foot within an hour. Shorter walks on the interior trails will guide visitors on a scenic loop around Mundy Lake or to the

Riverview Forest is a dedicated urbar forest, with many trails for walking and jogging within a forested natural setting

7 leash from dawn to 10:00 a.m. wit the exception of the trails leading to Mundy Lake (dogs are prohibited from this area at all times) and the Mundy Park Community Path (i.e. dogs must be on-leash on this trail at all times).

Legend

Bike Park

Off-Leash

Boating

Parking

Washrooms

ACCESSIBILITY

Many of Coquitlam's trails are accessible and user friendly. Accessible trails are hard surface (in Mackin Park and Town Centre Park), and natural surface (in Mundy Park, Como Lake Park and Coquitlam River Park), which all have trails with slopes less than 5%. Trail accessibility may vary.

Explore the great outdoors

Trail Maps and Guide

explore | play | discover

DOGS ON TRAILS

Pets are members of the family, and Coquitlam has a variety of parks and off-leash areas where you and your dog can enjoy the outdoors together. But remember, your unleashed dog can be prey for predators such as coyotes or black bears, so keep them safe.

Leashed dogs are allowed on all Coquitlam trails. Dogs must not enter the lakes or wetland areas at any time. Always pick up after your dog, respect nature and stay on the trails.

Parks or Trails with Off-Leash Areas:

- ❖ Bramble Park 2775 Panorama Drive.
- ❖ Glen Park 1149 Westwood Street.
- ❖ Miller Park 900 Oakview Street.
- Mundy Park 641 Hillcrest Street, entrance off Chilko
- ❖ Ridge Park − 1685 Parkway Boulevard.

Visit coquitlam.ca/dogparks for complete details.

BE SAFE OUTDOORS TRAIL ETIOUETTE

Share the trails, share the responsibilities. A few things to remember when using the trails:

- Tell a friend where you are going and when you expect
- Hiking with others is safer than hiking alone. Go only as far as the slowest person can safely go.
- Show consideration for other trail users.
- Respect nature and stay on the trails. The ravines and natural areas contain habitats that are sensitive to the presence of people and
- Make yourself familiar with the off-leash dog regulations and clean up after your dog
- Smoking is not permitted in any Coquitlam park or trail.
- When bicycling on multiuse paths, be courteous to pedestrians.

URBAN WILDLIFE

Be Bear Aware

Bears and wildlife have been living in Coquitlam long before humans. As our population grows, wildlife habitat and natural food sources diminish While enjoying our outdoors you may encounter: black bears, bobcats, coyotes, deer, racoons and skunks.

- Look for posted signs about recent activity.
- Watch ahead for bears or for their tracks.
- Make plenty of noise when travelling.
- Do not feed wildlife.
- Do not capture or disturb wildlife as they are protected by federal and provincial law.



EXPLORE THE GREAT OUTDOORS

There's no need to travel far o explore the great outdoors. Coquitlam has some great parks.

Find out all you want to know about Coquitlam's parks and trails at coquitlam.ca/parkfinder.

Above all.

Vancouver Coast & Mountains





Southwest Coquitlam

Westminster

Central and South Coquitlam Trails

Port

Coquitlam

Colony Farm

Regional Park

Mundy Park & **Riverview Forest**

a Como Lake Park

See inset

- Miller Park (588m) 900 Oakview Street A pleasant green space with a ball diamond, open grass areas and creekside nature trails. Some trails have stairs.
- Mackin Park (1.6km) 1046 Brunette Avenue A park with ball diamonds, grass fields, walking path, skate park and spray park.

- Dawes Hill Park (557m) 2215 Dawes Hill Road A peaceful neighbourhood park with forest trails and a playground.
- **Pacific Reach Linear Park** (Don Roberts Park) (582m) 1780 United Boulevard A nature trail along Como Creek, connecting United Boulevard to Don Roberts Park, where views of the Fraser River can be enjoyed.
- Mariner Park (826m) 2985 Mariner Way A forested park with trails, tennis courts and a playground.

- Riverview Park (564m) 728 Clearwater Way A sports park and playground with a walking trail that circles the park.

Colony Farm Regional Park

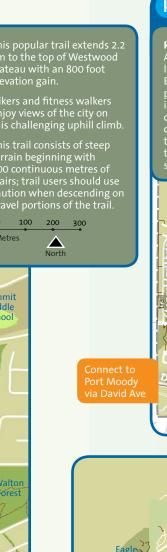
(6.5 km)

Colony Farm Road, off Lougheed Highway With large, open areas of natural grasses and fields, the park is an excellent location to spot birds such as hawks and herons. There is also picnicking, wildlife viewing and community gardens. Visit metrovancouver.org for more information.



Use of Coquitlam parks and trails is at your own risk. The City of Coquitlam shall not be liable for any injury or damage caused while using the parks and trails.

Pet owners are legally responsible for any injury caused by their animal.



Westwood Plateau Trails

Ridge Park Trails

Westwood Plateau Golf Academy

EP

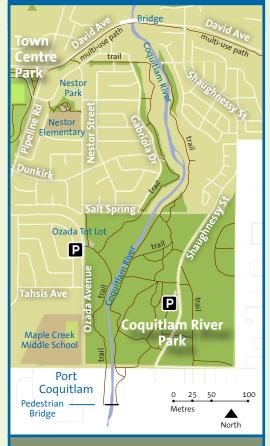
Portions of the Hoy Creek Trail quire "on-street use of sidewalks and crosswalks to complete the overall route and are marked with a white dashed line

surface trail that is suitable for walking and

Hoy Creek Trail A flat, gravel

Town Centre Park & Hoy Creek Trails

m Coquitlam River Trails



Bike Park

Off-Leash

Parking

Legend





Boating

Washrooms

Fishing





Deboville Slough

Pitt River

Port Coquitlam

Northeast Coquitlam Trails

Coquitlam Crunch Trail
See inset

Westwood Plateau Trails

Town Centre Park & **Hoy Creek Trail** See inset

Coquitlam River Trails
See inset

Malton Park (890m) 1255 Durant Drive

A dedicated urban forest with nature trails offering visitors a natural outdoor experience.

DeBoville Slough (4.1km) 4100 Cedar Drive

A dyke trail to be enjoyed by walkers, joggers and cyclists. The trail guides visitors along wetlands and berry farms, offering beautiful views of the Pitt River and Coastal Mountains.

Minnekhada Regional Park

This 175-hectare park has close to 10km of trails, where visitors can spy abundant wildlife. The park is also home to the Minnekhada Lodge, an elegant heritage building. Visit metrovancouver.org for more information.

Pinecone Burke Provincial Park A 38,000 hectare park with access to excellent hiking trails and canoeing opportunities. Visit env.gov.bc.ca/bcparks for more information.